Wasatch Front Regional Transportation Plan

Wasatch Choices 2040 Regional Visioning Process







Our Region's Transportation

How do we create the best transportation system for us, our children, our grandchildren?



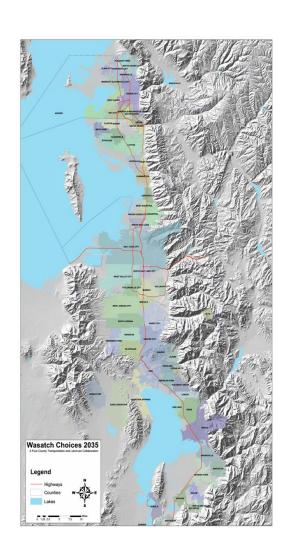
Regional Transportation Plan – RTP

- Provides guiding policy for
 - highways
 - public transit systems
 - bikeways and trails
- Addresses Growth and Congestion
- Prioritizes federal projects
- Forms basis of 5-year TIP



The Next RTP Process

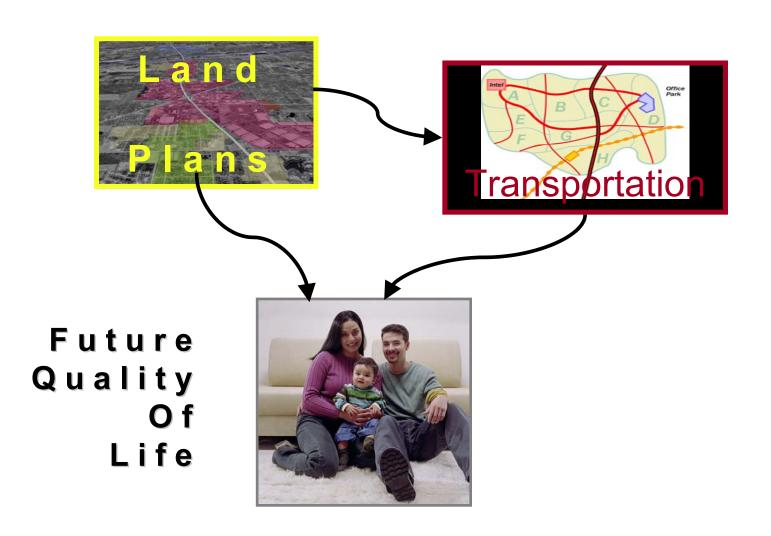
- New Features
 - Integrated with MAG
 - Safety and homeland security
 - Advanced environmental planning
- New Approach:
 Wasatch Choices 2040
 - Growth principles and strategies
 - Recognize interaction between land use & transportation
- Envision Utah invited to facilitate the visioning process



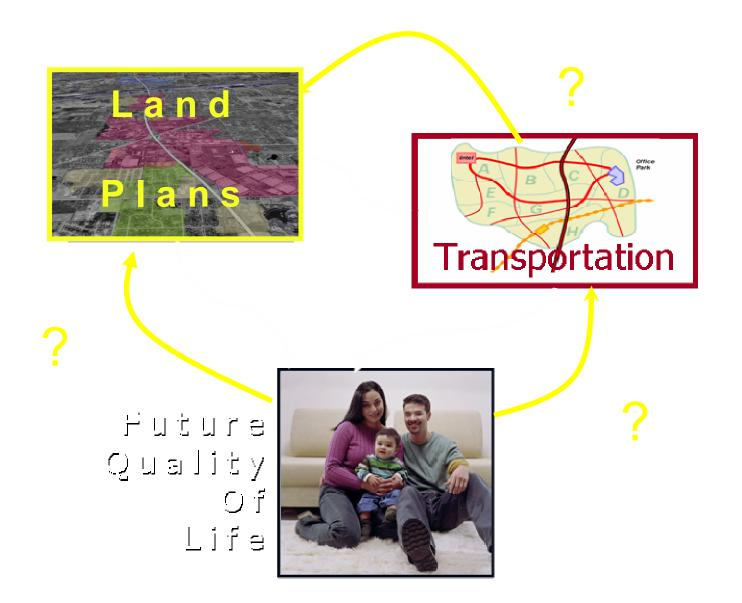
The Visioning Process

- Create alternative 30-year future scenarios
- Broad-based, grassroots public process
- Steering Committee guides the process
- Land use remains under local control
- Visioning process outcomes will guide creation of the RTP

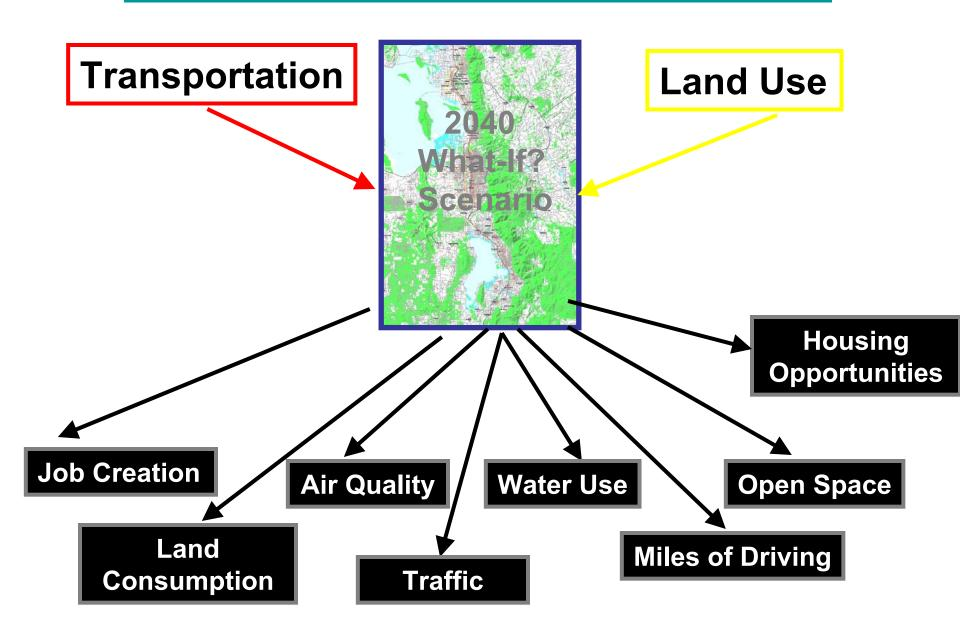
Conventional approach: one-way communication



Wasatch Choices: two-way dialogue



Evaluating the Scenarios



Stakeholder Workshops

Process: Groups 'build' their vision of:

- Roads and transit
- Neighborhoods & commerce
- Open space

Participants:

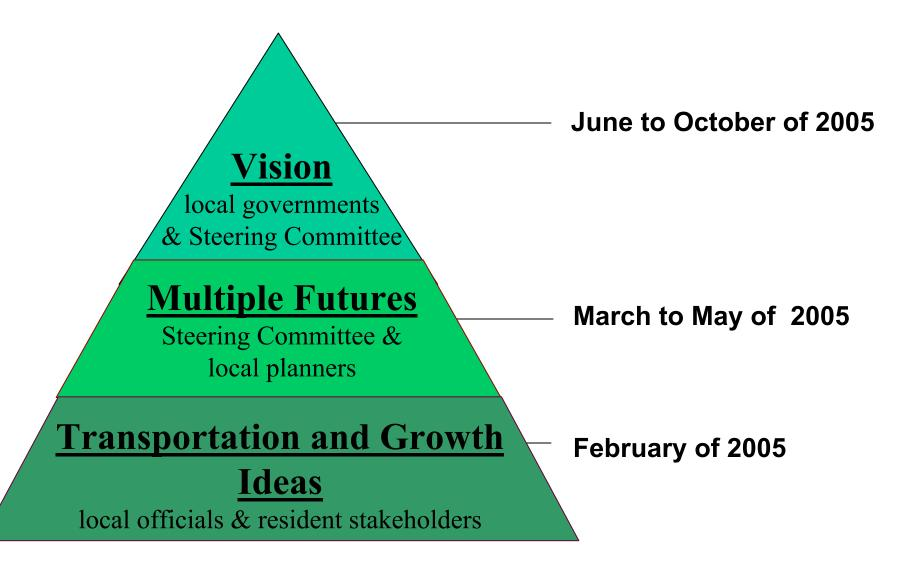
- Local officials
- Resident stakeholders



Product:

A range of ideas to develop the scenarios

Creating a Vision



Benefits from the Visioning Process

- Enhances economic vitality and job creation
- Reduces gridlock
- Cleaner air
- Reduces sprawl
- Conserves water



Improves housing affordability

Wasatch Front Regional Transportation Plan

Wasatch Choices 2040 Regional Visioning Process





